

# HIDEOUT, UTAH PLANNING COMMISSION REGULAR MEETING AND PUBLIC HEARING

## February 16, 2023 Agenda

PUBLIC NOTICE IS HEREBY GIVEN that the Planning Commission of Hideout, Utah will hold its regular meeting and public hearing electronically for the purposes and at the times as described below on Thursday, February 16, 2023

This meeting will be an electronic meeting without an anchor location pursuant to Planning Commission Chair Anthony Matyszczyk's February 13, 2023 No Anchor Site determination letter.

All public meetings are available via ZOOM conference call and YouTube Live. Interested parties may join by dialing in as follows:

**Zoom Meeting URL:** <a href="https://zoom.us/j/4356594739">https://zoom.us/j/4356594739</a>

**To join by telephone dial:** US: +1 408 638 0986 **Meeting ID:**435 659 4739

YouTube Live Channel: https://www.youtube.com/channel/UCKdWnJad-WwvcAK75QjRb1w/

## Regular Meeting and Public Hearing 6:00 PM

I. Call to Order

1. February 13, 2023 No Anchor Site Determination Letter

- II. Roll Call
- III. Approval of Meeting Minutes
  - 1. January 19, 2023 Planning Commission Minutes DRAFT
- IV. Agenda Items
  - 1. Planning Commissioner resignation
  - 2. Update on potential Hideout Fire Station
  - 3. Preliminary discussion of a potential development Bloom at Hideout (the Salzman property)
- V. Public Hearing
  - 1. <u>Discussion and consideration of amending the Town's Annexation Policy Plan to include additional acreage in Wasatch County, southeast of Hideout. Input will be heard and considered from members of the public and affected entities at this time.</u>
- VI. Meeting Adjournment

Pursuant to the Americans with Disabilities Act, individuals needing special accommodations during the meeting should notify the Mayor or Town Clerk at 435-659-4739 at least 24 hours prior to the meeting.

## File Attachments for Item:

1. February 13, 2023 No Anchor Site Determination Letter



#### February 13, 2023

## DETERMINATION REGARDING CONDUCTING TOWN OF HIDEOUT PUBLIC MEETINGS WITHOUT AN ANCHOR LOCATION

The Planning Commission Chair of the Town of Hideout hereby determines that conducting a meeting with an anchor location presents a substantial risk to the health and safety of those who may be present at the anchor location pursuant to Utah Code section 52-4-207(5) and Hideout Town Resolution 2022-R-17. The facts upon which this determination is based include: The seven-day rolling percent and number of positive COVID-19 cases in Utah has been over 14.72% of those tested since February 3, 2023. The seven-day number of positive cases has been, on average, 194.7 per day since February 8, 2023.

This meeting will not have a physical anchor location. All participants will connect remotely. All public meetings are available via YouTube Live Stream on the Hideout, Utah YouTube channel at: https://www.youtube.com/channel/UCKdWnJad-WwvcAK75QiRb1w/

Interested parties may join by dialing in as follows:

Meeting URL: <a href="https://zoom.us/j/4356594739">https://zoom.us/j/4356594739</a>
To join by telephone dial: US: +1 408-638-0986

Meeting ID: 4356594739

Additionally, comments may be emailed to <a href="mailed-emailed-hideoututah@hideoututah.gov">hideoututah@hideoututah.gov</a>. Emailed comments received prior to the scheduled meeting will be considered by the Planning Commission and entered into public record.

CORPORATE

This determination will expire in 30 days on March 15, 2023.

BY:

iy Matyszczyk, /
nning Commission Chair

ATTEST:

athleen Hopkins, Deputy Town Clerk

## File Attachments for Item:

1. January 19, 2023 Planning Commission Minutes DRAFT

1		Minutes		
2	Town of Hideout			
3	Planning Commission Regular Meeting and Public Hearings			
4		January 19, 2023		
5	6:00 PM			
6				
7 8	The Planning Commission of	Hidaaut Wasatah County Utah mat in Pagular Maating on January 10		
9	The Planning Commission of Hideout, Wasatch County, Utah met in Regular Meeting on January 19, 2023 at 6:00 PM electronically via Zoom meeting due to the ongoing COVID-19 pandemic.			
10	2023 at 0.00 1 We electronically via 20011 meeting due to the origining COVID-19 pandemic.			
11	Regular Meeting and Public Hearing			
12 13	I. Call to Order			
14	<del></del>	d the meeting to order at 6:10 PM and referenced the current No Anchor		
15	Site letter which was included in the meeting materials. All attendees were present electronically.			
16				
17	II. Roll Call			
18	PRESENT:	Chair Tony Matyszczyk		
19		Commissioner Rachel Cooper (alternate)		
20		Commissioner Jonathan Gunn		
21		Commissioner Ryan Sapp		
22 23		Commissioner Glynnis Tihansky Commissioner Donna Turner		
23 24		Commissioner Donna Turner		
25	STAFF PRESENT:	Polly McLean, Town Attorney		
26		Thomas Eddington, Town Planner		
27		Timm Dixon, Head of Engineering and Public Works		
28 29		Alicia Fairbourne, Town Clerk Kathleen Hopkins, Deputy Town Clerk		
30		Ratificel Hopkins, Deputy Town Clerk		
31	OTHERS IN ATTE	NDANCE: Jason Boal, Robert Hughes, Amy Cribbs, Katie Shepley and		
32		ed in using proper names in Zoom.		
33				
34	III. Approval of Meeting M	<u> </u>		
35	Commissioner Donna Turner	noted one addition to the December 1, 2022 draft minutes regarding the		
36	Creekside annexation discussion regarding proposed density, which was incorporated in the approved			
37	minutes.			
38	Motion: Commissioner Tihansky made the motion to approve the December 1, 2022 Planning			
39	Commission Minutes. Commissioner Gunn made the second. Voting Yes: Commissioners Cooper,			
40	Gunn, Matyszczyk, Sapp, Tihansky, and Turner. Voting No: None. The motion carried.			
41				
42				
43				
-				

#### IV. Agenda Items

## 1. <u>Discussion and consideration of amending the Town's Annexation Policy Plan to include</u> additional acreage in Wasatch County, southeast of Hideout

Town Planner Thomas Eddington discussed this item to consider an expansion of the Town's Annexation Declaration Area (ADA) and to hear any input from affected entities. He advised the Planning Commissioners this discussion was solely related to consideration of the ADA map and there would not be a vote on the matter at this meeting. Mr. Eddington added this discussion was not specific to the proposed Benloch Ranch annexation which would be covered in a future Annexation application procedure if the ADA was expanded to include this property.

Mr. Eddington reviewed the Staff Report included in the meeting materials and highlighted the existing ADA boundary map and the proposed expansion area under consideration which would add approximately 4,000 acres to the ADA. He noted the affected entities including Wasatch County, Heber City, Wasatch School District, and area utility providers had received notification of this process and were invited to provide input, either at this meeting or in written comments sent to the Town Recorder within the next ten days.

Mr. Eddington responded to questions from the Planning Commissioners on the proposed map and stated a full assessment of all the affected property parcels in addition to the Benloch Ranch property would be done in the next step of this process. Mr. Eddington clarified the border with Heber City on the proposed map was currently included in the Heber City ADA, and an expanded ADA could not include any "islands" of parcels not included in the ADA (i.e., the resulting ADA must consist of contiguous parcels). He also noted the Planning Commissioners should consider a potential ADA expansion relative to the Town General Plan's goals, and an approval of the ADA expansion would not obligate the Town to annex any additional property however it was a required initial step to be completed in order to consider any future annexation.

Mr. Eddington stated the next step for this ADA expansion process would include a Public Hearing at the February Planning Commission meeting and another Public Hearing with Town Council, potentially at its March meeting.

Commissioner Glynnis Tihansky asked if a future school location was contemplated for inclusion in this expanded annexation area, and if so, what would the distance and travel time be from the existing homes in Hideout. Mr. Eddington stated this analysis would be conducted along with other required services as part of a specific annexation application at a future stage.

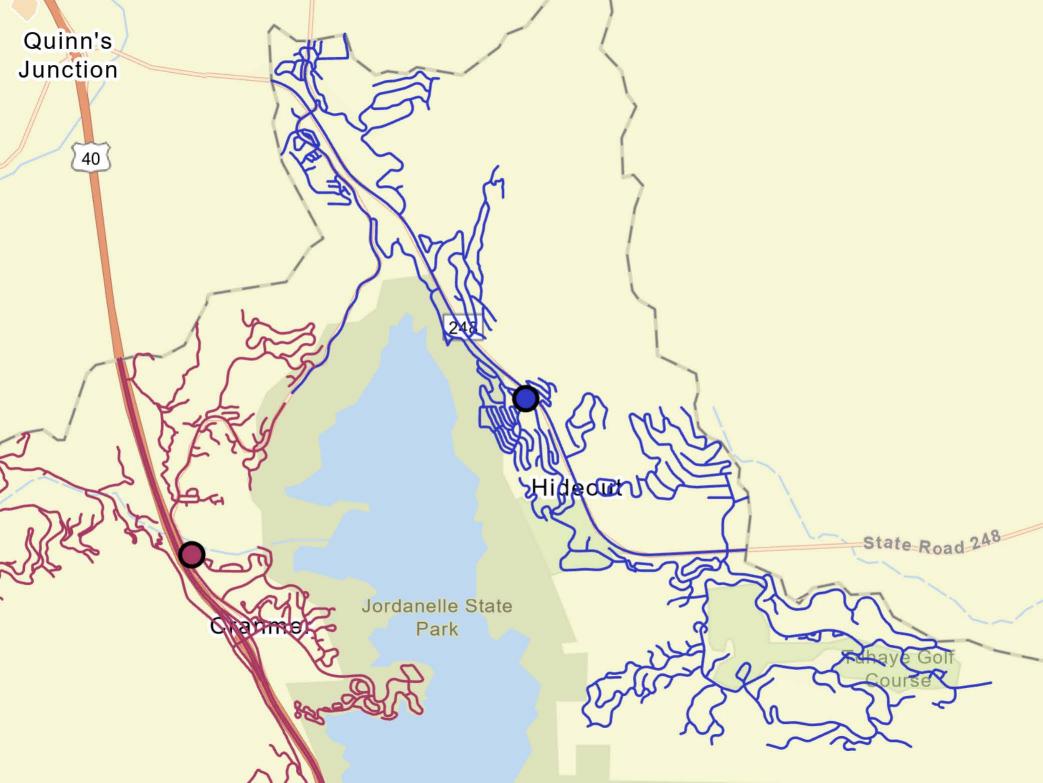
Commissioner Jonathan Gunn asked to hear from the Town's engineering team regarding the impact such an expansion could have on infrastructure and service capacity. Mr. Timm Dixon, Head of Engineering, responded any potential future annexation would impact Town staff resources and would be considered in that annexation approval process. Mr. Eddington noted such service requirements would be outlined in a future Development Agreement. Commissioner Gunn requested the Town's Public Works team be included throughout any annexation considerations.

In response to a question from Commissioner Tihansky on the specific boundary map, Mr. Eddington stated a more detailed map would be included in the future to denote the exact parcels and boundaries more clearly.

1 2 3	Upon completion of discussion and questions from the Planning Commissioners, Chair Matyszczyk opened the floor for any comments from the affected entities or other members of the public at 6:49 PM. There were no public comments.	
4 5 6	Commissioner Gunn suggested Town Staff reach out proactively to the various affected entities to solicit their input. Mr. Eddington noted the team had reached out to Wasatch County already and would continue to meet with other entities.	
7		
8	V. Meeting Adjournment	
9 10 11 12 13	Prior to adjourning the meeting, Chair Matyszczyk asked the Planning Commissioners to consider a resumption of in-person meetings in the coming months. Town Attorney Polly McLean noted other government bodies had resumed in-person or hybrid in-person/Zoom meetings, and the ultimate decision to resume in-person meetings would be predicated on an evaluation of health and safety concerns.	
14	There being no further business, Chair Matyszczyk asked for a motion to adjourn.	
15 16 17	Motion: Commissioner Gunn moved to adjourn the meeting. Commissioner Tihansky made the second. Voting Yes: Commissioners Cooper, Gunn, Matyszczyk, Sapp, Tihansky and Turner. Voting No: None. The motion carried.	
18	The meeting adjourned at 6:59 PM.	
19 20		
21		
22 23	Kathleen Hopkins, Deputy Town Recorder	

## File Attachments for Item:

2. Update on potential Hideout Fire Station

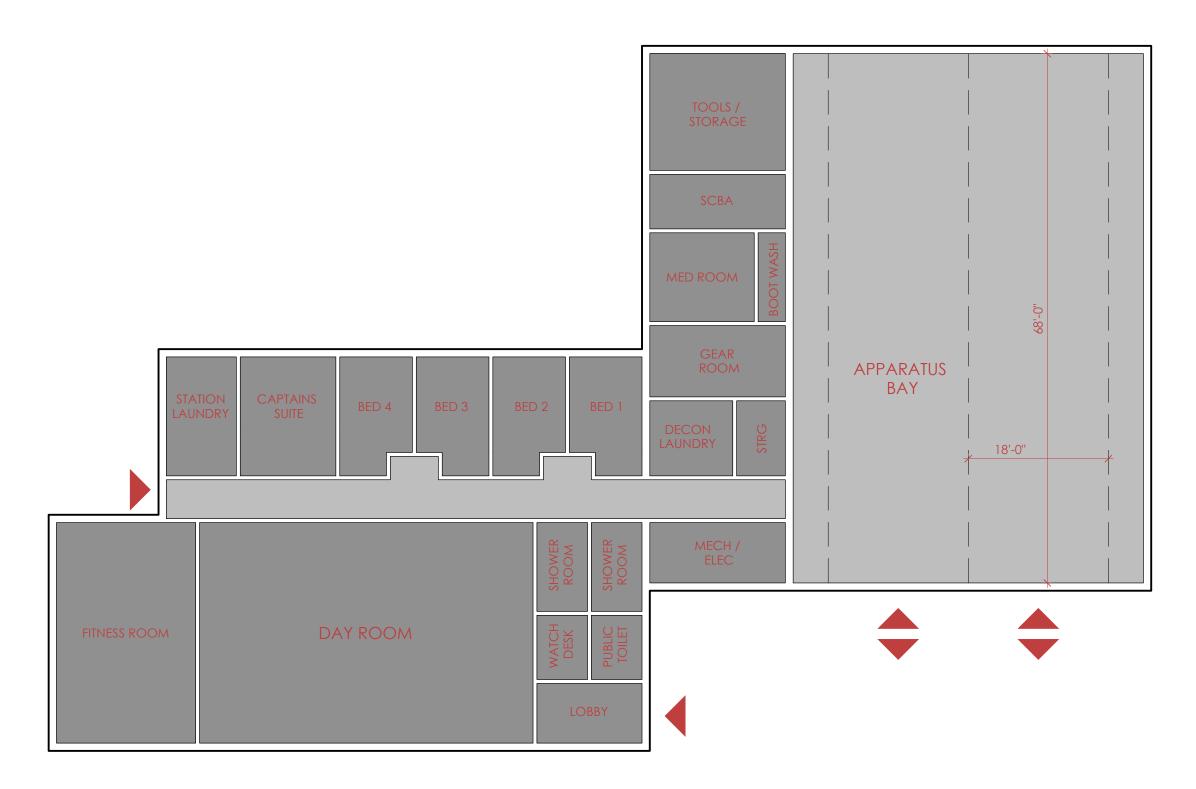


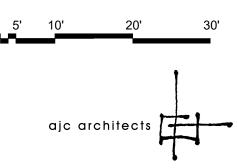
UNTOUCHED LAND ~2.45 ACRES FIRE STATION PLOT ~0.91 ACRES REAR SETBACK REAR SETBACK +6455.25 25' 50' 100'

**OPTION 1 - BACK IN STATION** 

WASATCH FIRE DISTRICT - HIDEOUT STATION TEST FIT FEB 09, 2023







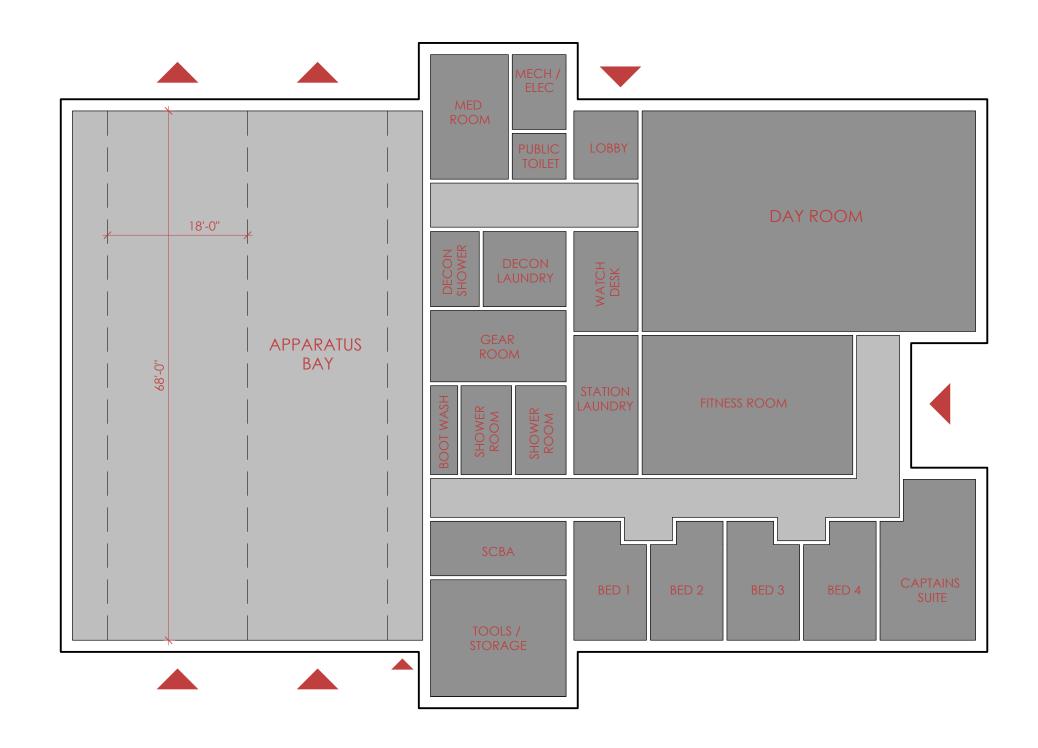
## **OPTION 1 - BACK IN STATION**

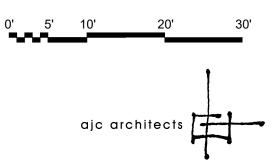
WASATCH FIRE DISTRICT - HIDEOUT STATION TEST FIT FEB 09, 2023

UNTOUCHED LAND ~2.35 ACRES FIRE STATION PLOT ~1.01 ACRES REAR SETBACK REAR SETBACK +6455.00 +6468.00 100'

**OPTION 2 - SINGLE STOREY, PULL THROUGH STATION** 

ajc architects





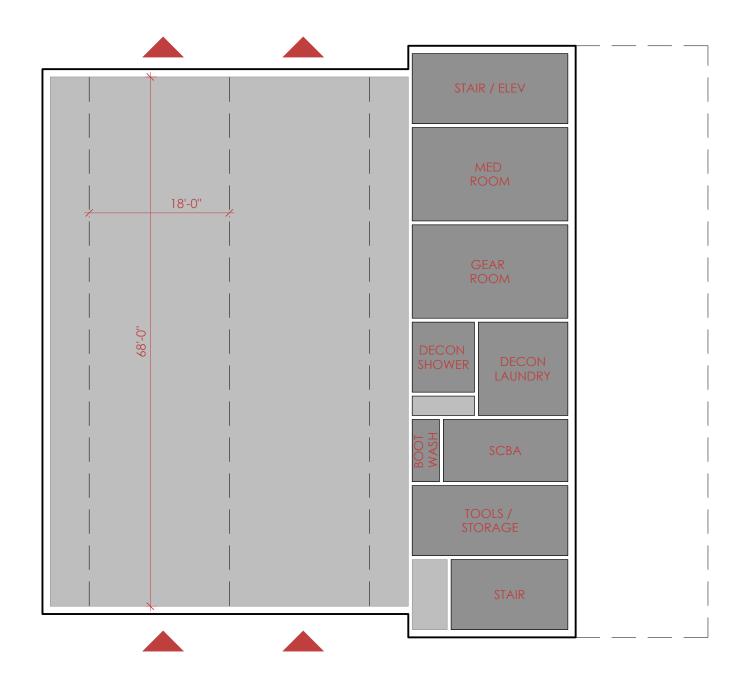
## **OPTION 2 - SINGLE STOREY, PULL THROUGH STATION**

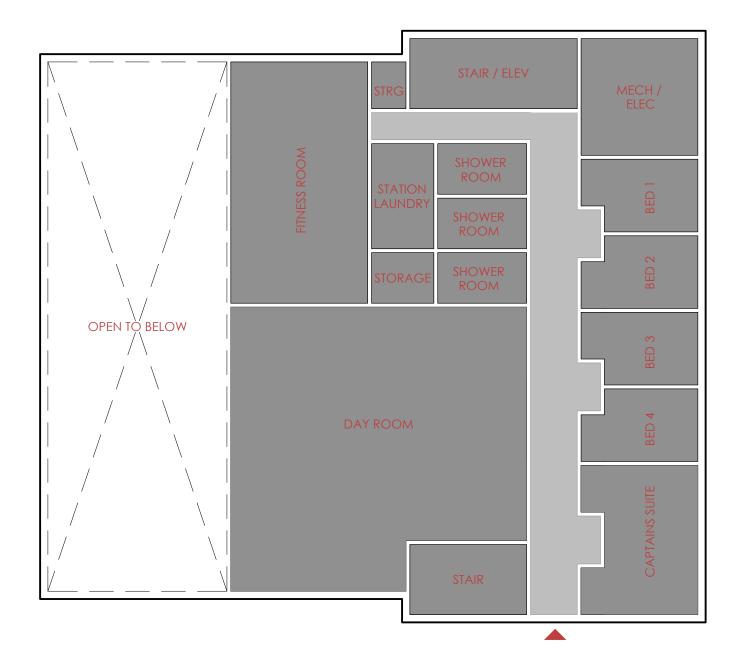
UNTOUCHED LAND ~2.66 ACRES FIRE STATION PLOT ~0.71 ACRES REAR SETBACK +6555.00 REAR SETBACK 100'

**OPTION 3 - PULL THROUGH, 2-STOREY STATION** 

WASATCH FIRE DISTRICT - HIDEOUT STATION TEST FIT FEB 09, 2023









ajc architects

20'

### File Attachments for Item:

1. Discussion and consideration of amending the Town's Annexation Policy Plan to include
additional acreage in Wasatch County, southeast of Hideout. Input will be heard and considered
from members of the public and affected entities at this time.



## **Staff Review for Planning Commission**

To: Chairman Tony Matyszczyk

Town of Hideout Planning Commission

From: Thomas Eddington Jr., AICP, ASLA

Town Planner

Re: Annexation Declaration Area (ADA) – Proposed Expansion

Date: February 16, 2023 Planning Commission Meeting

Submittals: An updated map prepared by Integrated Planning & Design based upon an

updated map provided by the Benloch Ranch planning team on February 2,

2023

### **Project Background**

Consideration of a possible expansion of the ADA began after representatives from Benloch Ranch approached Hideout in late 2022 regarding possible annexation from Wasatch County into the Town of Hideout. Representatives from Benloch Ranch presented the project to the Planning Commission at its regularly scheduled meeting on December 1, 2022.

The Planning Commission held the first public hearing for the Annexation Declaration Area (ADA) expansion on January 19, 2023. This is the second public hearing for the Planning Commission to consider the ADA expansion and a vote to send a favorable or negative recommendation to the Town Council may be made at this meeting.

An updated map that includes some parcels that were left out (circled in red on the map). The area illustrated in grey with the horizontal line pattern is the proposed expansion area for the Annexation Declaration Area (ADA).

#### **Utility Provider Input**

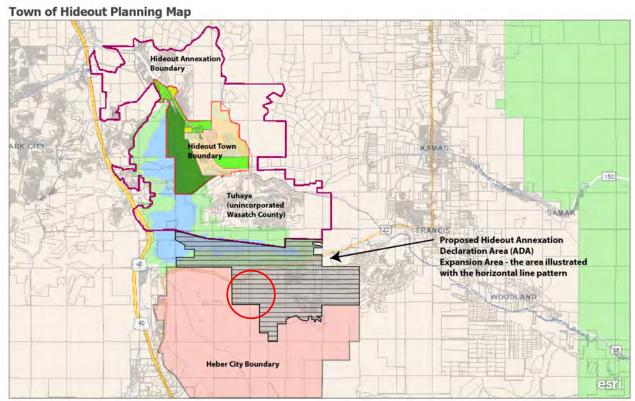
JSSD submitted a letter (see attached) that had a question about potential density allowances within the proposed ADA expansion area. The Planning Commission should be prepared to discuss the density proposed by Benloch Ranch, the driver behind this proposed ADA expansion. The following density was presented to the Planning Commission by the representatives for Benloch Ranch on December 1, 2022:

- > 1,500 Single-family units/Townhouse/Condo/Casitas
- > 300 hotel rooms and/or cabins for rent (nightly rentals)
- Golf Course and Lodge
- Community Lodge
- Kid's Ranch (recreation and daycare facility)
- > 65,000 SF of commercial development

Staff recommends the approved density per Wasatch County's initial approval for the Benloch Ranch project remain in place. These numbers will be confirmed at the time of the Benloch Ranch petition for annexation, a process that cannot begin until the ADA has been expanded. Again, an expansion of the ADA does not bind the Planning Commission or Town Council to automatically approve any subsequent petitions to annex into the Town of Hideout. The process to annex requires a significant amount of land use review, zoning district mapping and designations, and a thorough review of a financial impact analysis, an annexation agreement, among many other analyses.

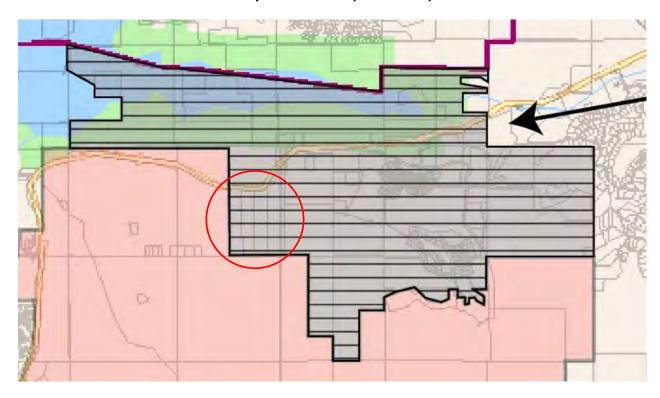
Staff has calls scheduled this week with the representatives of Benloch Ranch to better understand density allowances per project approvals in Wasatch County and JSSD to gain some additional detail regarding density concerns they may have.

#### **Context Map Including the Proposed ADA Boundary Expansion Area**



Planning map for the Town Of Hideout

## **ADA Expansion Area (zoomed in)**



#### Recommendation

Staff recommends the Planning Commission review the proposed ADA expansion, discuss issues and concerns, and consider forwarding a recommendation to the Town Council.

## Exhibit A – Letter from JSSD

(see following pages)



## **Jordanelle Special Service District**

P.O. Box 519 Heber City, UT 84032 OFFICE: (435) 654-9233

FAX: (435) 654-6396

January 30, 2023

Hideout Town Planning Commission Attn: Anthony Matyszczyk 10860 North Hideout Trail Hideout, UT 84036

RE: Comments on the Proposed Amendment to Hideout Town Annexation Policy Plan

Mr. Matyszczyk:

Thank you for the opportunity to provide comments on the Town of Hideout's proposed Amendment to its Annexation Policy Plan (the "Annexation Amendment"). All of the land proposed for inclusion in the Town's Expansion Area is within the existing boundaries of the Jordanelle Special Service District ("JSSD"). Specifically, the area described in the Annexation Amendment comprises a large part of what JSSD has designated as "Area C" for infrastructure planning purposes, shown in yellow below:

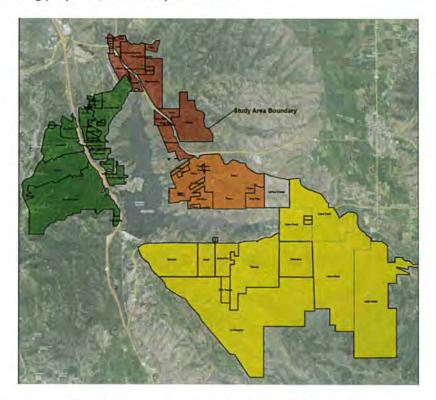


Figure 1: JSSD's service area. "Area C" is shown in yellow.

JSSD is the sole provider of culinary water and sanitary sewer services in Area C, and therefore JSSD is an "affected entity" as defined in the annexation statute. As you know, that statute requires the Town to address certain specific issues in its Annexation Policy Plan, including the interests of all affected entities such as JSSD.

JSSD has a strong interest in how land gets developed in its service area, and what entity approves those developments.

JSSD was created in the 1990s to provide water and sewer services in the Jordanelle basin. Bonds were issued and assessments levied on properties within the basin to fund the construction of system level improvements: a water treatment plant, sewer treatment plant, and pipelines and pump stations to collect and convey water and sewer. JSSD also acquired the water rights necessary to serve development in the Jordanelle basin.

The Town's current Annexation Policy Plan acknowledges JSSD's role as a water and sewer provider in the Expansion Area, and appropriately states that the Town intends to coordinate with JSSD on future expansions to the water and sewer systems. Nevertheless, neither the Annexation Policy Plan nor the Annexation Amendment are clear on whether the Town intends to expand its existing water and sewer systems — which were acquired from JSSD through an agreement in 2014 — as the Town annexes properties in the Expansion Area. While JSSD appreciates the Town's commitment to cooperating with JSSD, JSSD remains concerned about the potential for overlapping and inefficient systems, which increase the cost of water and sewer service for all residents in the Jordanelle basin.

JSSD wants to be explicit that it does not intend to convey any additional water or sewer infrastructure to the Town, or to give up its role as the primary water and sewer provider in Area C. On the contrary, the existing and planned infrastructure in Area C is crucial to JSSD's long-term plan to complete a full "loop" around the Jordanelle Reservoir, which will provide greater efficiencies for delivery of service throughout the Jordanelle basin.

Even if the Town ultimately decides not to construct duplicative water and sewer systems — and JSSD remains the sole provider of water and sewer services — annexation of the land in Area C is concerning to JSSD, JSSD has designed infrastructure based on anticipated densities in unincorporated areas. If the Town annexes land and then increases the allowable densities, JSSD may not have enough water infrastructure capacity to serve the increased densities.

Moreover, JSSD's current impact fees, which will be used to fund future infrastructure, are structured based on assumptions about development density in the Jordanelle basin, and on the assumption that JSSD will serve those new residents. The Town's Annexation Policy Plan, which raises questions about both future densities and the future provider of municipal services, threatens to upend the assumptions underpinning JSSD's impact fees.

Another concern arises from the location of the land identified in the Annexation Amendment, which is separated from the Town's current boundaries by both unincorporated land on the south border of the Town, and by the east arm of the Jordanelle Reservoir. I'm sure you understand that the Town can only annex areas that are contiguous to the existing boundaries of the Town. That means it could be many decades before the Town could annex the area shown in the Annexation Amendment.

That is a problem because the inclusion of land in an Expansion Area has immediate effects on the development of unincorporated areas. Under state law, Wasatch County would have to provide the Town with notice of any proposed development within the Expansion Area and give the Town up to 90 days to provide comments. That will unnecessarily slow down the development process for land that the Town presently doesn't have any real interest in.

In short, JSSD owns extensive sanitary sewer and culinary water infrastructure in Area C, as well as extensive water rights necessary to serve that area. The Town's Annexation Amendment does not explain why it is necessary or prudent, in the Town's view, to annex areas that already have access to municipal services.

JSSD appreciates its positive working relationship with the Town, and credits the current administration with fostering that relationship. JSSD offers this letter to make clear that JSSD still has concerns about the Annexation Policy Plan generally, and about the potential annexation of land in Area C specifically. JSSD is hopeful that the recent positive interactions between the Town and JSSD will continue, and that we can work together as the Town grows, such that JSSD can continue to provide water and sewer services to this area in the most efficient manner and the lowest possible cost to residents of the Jordanelle basin.

Page 3 of 3 Hideout Annexation Amendment January 30, 2023

Sincerely,

Max Covey General Manager



## Staff Review for Planning Commission

To: Chairman Tony Matyszczyk

Town of Hideout Planning Commission

Thomas Eddington Jr., AICP, ASLA From:

Town Planner

Annexation Declaration Area (ADA) - Proposed Expansion Re:

January 19, 2023 Planning Commission Meeting Date:

Submittals: A map prepared by Integrated Planning & Design based upon a map provided as

part of the Benloch Ranch Concept Plan submittals for the December 1, 2022

Planning Commission meeting.

#### **Project Background**

Representatives from Benloch Ranch approached Hideout in late 2022 regarding possible annexation from Wasatch County into the Town of Hideout. The Applicant presented the project to the Planning Commission at its regularly scheduled meeting on December 1, 2022. The following land uses were generally presented:

- > 1,500 Single-family units/Townhouse/Condo/Casitas
- > 300 hotel rooms and/or cabins for rent (nightly rentals)
- Golf Course and Lodge
- Community Lodge
- Kid's Ranch (recreation and daycare facility)
- > 65,000 SF of commercial development

Before the Town of Hideout can consider or accept an application (a petition for annexation) from the Benloch Ranch, the Town has to formally go through the process to expand the Annexation Declaration Area (ADA) because the Benloch Ranch area is not in the current town ADA. The public meeting on January 19, 2023 with the Planning Commission is the first step of that process. After a minimum of a public meeting and a separate public hearing with the Planning Commission, a recommendation is forwarded to the Town Council who will hold a separate public hearing as required per state law.



The proposed scale of the area recommended for inclusion within Hideout's ADA is significant it would more than double the size of Hideout. Some of the area proposed for inclusion in Hideout's ADA is currently within Heber's Annexation Declaration Area but state law allows ADA boundaries to overlap leaving the decision to the landowners regarding which jurisdiction they may wish to petition for annexation.

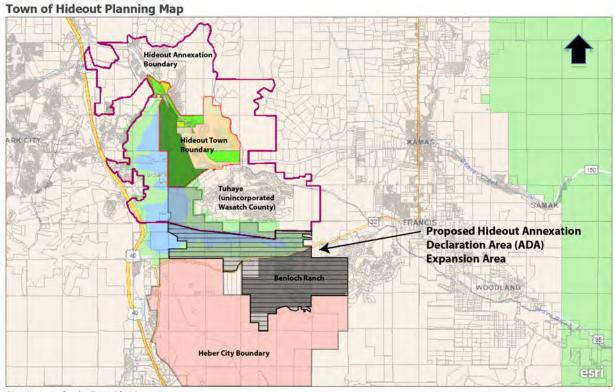
Today's public hearing, per state code, is to allow affected entities to comment on the expansion of the ADA area. "Affected Entities" are defined under Utah State Code Section 10-2-401 as:

#### "Affected entity" means:

- . . . (ii) a county of the third, fourth, fifth, or sixth class in whose unincorporated area the area proposed for annexation is located, if the area includes residents or commercial or industrial development;
- a local district under Title 17B, Limited Purpose Local Government Entities -Local Districts, or special service district under Title 17D, Chapter 1, Special Service District Act, whose boundary includes any part of an area proposed for annexation;
- a school district whose boundary includes any part of an area proposed for annexation, if the boundary is proposed to be adjusted as a result of the annexation; and
- a municipality whose boundaries are within 1/2 mile of an area proposed for annexation.



#### Context Map Including the Proposed ADA Boundary Expansion Area and **Approximate Benloch Ranch Site in Relation to Hideout**



Planning map for the Town Of Hideout

Utah AGRC | Utah Geospatial Resource Center, Esri, HERE, Garmin, SafeGraph, GeoTechnologies, Inc, METI/NASA, USGS, Bureau of Land Management, EPA, NPS, USDA

\* The proposed ADA expansion area is indicated by the black horizontal lines

The map and boundaries indicated above must be reviewed and confirmed accurate, specifically the Heber City boundary. The ADA should attempt to avoid gaps between or overlaps with the expansion areas of other municipalities Once proposed, any potential annexation cannot create any 'island' of property that would remain in unincorporated Wasatch County and fully surrounded by jurisdictional boundaries for Hideout and Heber City.



#### **General Plan Analysis**

Annexation Declaration Areas, new development proposals and pending requests for annexation can have significant impacts on the community. As such, they must conform to recommendations and requirements of the General Plan. The 2019 General Plan for Hideout (link here: https://hideoututah.gov/wp-content/uploads/2019/09/2019.08.22-Annexation-Plan.pdf) includes the following Vision Statement:

## 2.1 Vision Statement

Hideout, Utah is a community that treasures both its residents and its environment. As such, Hideout's vision is to:

preserve outstanding

2.1.1 To Preserve Outstanding Views,

All development will be intentionally designed around enhancing and accentuating the existing environment, recreational open space, and livability of the community.

cultivate an inviting neighborhood atmosphere

2.1.2 To Cultivate an Inviting Neighborhood Atmosphere,

The intensity of land use will be managed to promote the design standards and environmental ideals laid out in the General Plan and other town documents.

connected community

> 2.1.3 To Build a Connected Community,

Public gathering spaces and appropriate commercial growth will be accessible by a variety of transportation options.





The 2019 General Plan's Applicable Goals include:

## 3.4.1 Hideout's land use goals are to:

- 1. Preserve the viewsheds, green space, and unique topography by updating and enforcing a zoning code that reflects Hideout's Community Vision.
- 2. Maintain the unique character of Hideout by managing intensity of land use and promoting a mix of residential and commercial uses appropriate for the community.

## 9.4.1 Hideout's annexation goals are to:

- 1. Provide well-planned, fiscally responsible annexations based on Hideout's development needs.
- 2. Pursue annexation to ensure development aligned with the Community Vision and other goals outlined in the General Plan.

### 5.4.1 Hideout's economic development goals are to:

- 1. Increase the livability of Hideout by encouraging appropriate commercial uses to serve resident needs.
- 2. Coordinate with local developers to enhance public gathering spaces and community connectivity.
- 3. Encourage commercial uses that are financially beneficial to the Town to improve resident quality of life and generate revenue to expand and maintain public infrastructure.

## 4.5.1 Hideout's housing goals are to:

- 1. Create an inviting neighborhood atmosphere by implementing design standards to coordinate the aesthetic and cohesiveness of the built environment.
- 2. Encourage a balanced mix of housing types to provide desirable options for current and potential residents.

The Planning Commission must review the Town of Hideout's General Plan and determine if the proposed expansion of the Town's Annexation Declaration Area meets the goals and intent as outlined in the General Plan.



Even if Hideout choses to expand the ADA area based on the policies above, it is not obligated to annex the Benloch Ranch area. That petition will be reviewed on its own merits and pursuant to a different section of State Code. If the area is brought into the ADA, it will be part of the ADA whether or not Benloch is annexed.

The Benloch Ranch proposal that was presented to the Planning Commission at the December 1st Planning Commission meeting included the following concept plan:

#### **General Concept Plan for Benloch Ranch**

## DEVELOPMENT SUMMARY



#### RESIDENTIAL:

- 776 Single Family Homes
- 350 TH/Condo/Casitas (1,000sf)
- 550 TH/Condo/Casitas (1,500sf)

#### HOSPITALITY:

- 145-unit Fireside Resort (cabins)
- 200-key Luxury Hotel (golf & spa)

#### COMMERCIAL:

- Golf Course & Lodge (30k sf lodge)
- Non-golf community lodge (30k sf)
- Boutique Grocery (6k sf)
- Community Retail (café, gear rental, workout studio, etc. totaling 35k sf)
- Storage Units
- Kids' Ranch (tow rope, ski hill, daycare facility, etc.)
- Paddleboarding Barn (7.5k sf)
- Equestrian Center (20k sf)



The following is a quick assessment of the proposed concept plan relative to the goals laid out in the General Plan. This list is not fully inclusive but is rather a starting point for the Planning Commission to begin review of as part of the proposed ADA expansion:

#### Annexation Goals:

Pursue fiscally responsible annexations - As part of any annexation petition, the Hideout Town Code requires an in-depth fiscal analysis to ensure any annexation is a financial benefit to the community. A detailed analysis shall be submitted by the Applicant. This is in addition



to the required fee to be paid by the Applicant for the Town to secure an independent thirdparty financial review of the proposed annexation.

 Align potential annexation with the Vision and goals outlined in the General Plan – essentially an assessment/review of the Vision statement and applicable goals.

#### Land Use Goals:

- Preserve viewsheds, greenspace, and topography the proposed concept plan includes a significant percentage of greenspace including a golf course. Additional assessment should be coordinated with the Applicant to better understand which areas of the proposed concept plan will be preserved in their native condition vs. which areas will be created as new park/greenspaces.
- Promote a mix of commercial and residential districts the plan includes a variety of residential development types as well as commercial development. Additional recreational amenities are also proposed. As the Planning Commission considers the ADA expansion, specific metrics for the Benloch Ranch should be incorporated into future annexation (or master development) agreement – metrics that define the exact number of Equivalent Residential Units (ERUs) and Equivalent Commercial Units (ECUs).

#### Housing Goals:

- Create a neighborhood sense of place by way of quality design standards detailed designs for future housing have not been submitted but the Planning Commission should require a detailed set of design document submittals all housing (and commercial) development proposed for the Benloch Ranch. Quality architectural design, landscape standards, signage, etc. should be reviewed prior to annexation.
- Encourage a balanced mix of housing types the Planning Commission should ensure a variety of housing types including cottage development, multi-family development, singlefamily housing, and possible du-plex and/or tri-plex opportunities.

#### Economic Goals:

- Increase access to commercial opportunities for day-to-day living A detailed plan that outlines the type and proposed phasing for commercial development shall be provided by the Applicant. A small grocer, pharmacy, coffee shop, mix of restaurants, recreational/fitness facilities, etc. should be included in this commercial mix.
- Create and enhance public gathering spaces The Applicant should detail the type of public gathering spaces, parks, trails, community center space, etc. for the Planning Commission to review. Public gathering spaces are those spaces freely available to all residents of Hideout, not just Benloch Ranch residents.
- Ensure commercial tax revenue to fund necessary infrastructure and other needs As noted above, a fiscal analysis must be provided by the Applicant for Benloch Ranch in addition to the third-party consultant assessment selected by the Town Council.



#### **Hideout Annexation Declaration Area Plan**

In addition to the General Plan goals, any proposed annexation must meet the following goals of the Hideout Annexation Declaration Area (ADA) Plan:

- Goal 1. Increase livability and quality of life for Hideout residents by creating public spaces to congregate and recreate and by preserving the outstanding views around it.
- Goal 2. Enhance and expand current utilities including water, electricity, sewage, parks and telecommunications to account for current and future population growth (in cooperation with service districts and utility providers where appropriate).
- Goal 3. Establish the potential for additional schools within either the Wasatch or Summit School District so children can attend schools closer to Hideout and reduce their current commute time.
- Goal 4. Providing adequate recreational facilities for the enjoyment of Town residents.
- Goal 5. Protecting and enhancing, where possible, environmentally sensitive areas from inappropriate development.
- Goal 6. Balancing the tax base of the Town between residential housing and other types of development, including commercial.

#### Recommendation and/or Next Steps

The Planning Commission should review the proposed ADA boundary area and initial assessment included in this staff report and outline additional information to be provided by the Applicant. Affected entities will have the ability to make comments at today's meeting and for at least 10 days after todays public meeting. A public hearing will be held on February 16, 2023, prior to the Planning Commission making a formal recommendation to the Town Council. The Town Council will hold a public hearing on March 9, 2023 on this topic.



## Exhibit 1 **Annexation Declaration Area (ADA) Plan**



### **ANNEXATION DECLARATION**

#### Introduction

Utah law requires each municipality to prepare an annexation policy or plan. This document is prepared for the Town of Hideout ("Town") to satisfy that requirement.

This annexation policy, and other policies spelled out in the General Plan, provides policy guidelines to be used by the Town Council. The annexation policy allows the Town to balance the tax base of the community by anticipating future expansion of municipal and emergency services while protecting valuable open space and sensitive environmental areas.

The Town recognizes typical annexation procedures begin with landowners and their desire to have their property included within the municipal boundaries. In certain scenarios, the Town can be the instigator of an annexation petition. Therefore, while the Town and other municipalities can plan for future annexation, the timing of municipal expansion is primarily dependent upon landowners bringing petitions for annexation to the Town for approval.

The annexation policy is also incorporated as part of the General Plan. The terms and provision of this annexation policy provide the specific criteria that will guide the Town's decision whether to grant future annexation petitions. The Town's annexation policy is subject to change from time to time through normal municipal procedures.

#### BACKGROUND

In the 2001 session of the Utah State Legislature, statutes governing municipal annexations were amended to include a requirement for an annexation policy or plan.

#### STATUTORY REQUIREMENTS

This annexation policy plan was prepared and adopted by the Town pursuant to Utah Code §10-2-401.5. If any provision of this annexation policy plan is found to be inconsistent with state law, or any other provision of law or ordinance, that provision shall be severed and all remaining portions of this annexation policy plan shall remain in full force and effect.

#### **PURPOSES AND OBJECTIVES**

In order to prepare for future expansion of municipal services, to further the goals of the General Plan, to identify public safety boundaries, to plan for an appropriate growth balance, and to preserve environmentally sensitive areas, the goals of the annexation policy plan include, without limitation:

- GOAL 1. Increase livability and quality of life for Hideout residents by creating public spaces to congregate and recreate and by preserving the outstanding views around it.
- GOAL 2. Enhance and expand current utilities including water, electricity, sewage, parks and telecommunications to account for current and future population growth (in cooperation with service districts and utility providers where appropriate).
- GOAL 3. Establish the potential for additional schools within either the Wasatch or Summit School District so children can attend schools closer to Hideout and reduce their current commute time
- GOAL 4. Providing adequate recreational facilities for the enjoyment of Town residents.
- **GOAL 5**. Protecting and enhancing, where possible, environmentally sensitive areas from inappropriate development.
- **GOAL 6**. Balancing the tax base of the Town between residential housing and other types of development, including commercial.

#### PURPOSES FOR A WELL-DEFINED ANNEXATION POLICY PLAN

The Town Council finds that a well-defined annexation policy plan serves to bring property owners and Town officials together to formulate a land use pattern that can improve the community while allowing property owners the ability to realize the economic benefit of their property. The Town Council strives to find a balance between private property rights and community values. Objectives of property owners and the Town may sometimes differ. An effective annexation procedure can mitigate the tension often associated with the development process.

The Town encourages annexations where proper planning of an area can be completed, and premature replacement of infrastructure and improper circulation patterns can be avoided. Annexation petitions should include a specific plan for each annexation; including zoning, land use patterns, density, required infrastructure, financial analysis and other design elements.

#### **CHARACTER OF THE COMMUNITY**

Each community possesses unique characteristics that are important to protect. Such characteristics give a community a sense of place and help residents feel comfortable. A sense of pride can be established in the community by focusing on those amenities that residents' value and find worthy of protection. The Town has many unique characteristics, such as its beautiful mountain views, feeling of spaciousness, peacefulness, and a sense of community. Such attributes should be protected as the Town grows.

#### HISTORICAL DEVELOPMENT PATTERN

The Town of Hideout was originally developed as a residential community and as a place of peace and refuge for individuals and families. Hideout seeks to be a stable and well-functioning municipality focused on its residents and the environment.

#### ANTICIPATED FUTURE DEVELOPMENT PATTERN

New development should be sustainable and be beneficial to the community. If development of an area of proposed annexation does not in some way further the goals of the Town, it should not occur.

#### MUNICIPAL SERVICES IN UNINCORPORATED AREAS

Development in unincorporated areas may pose a future burden on Town resources if they are not annexed in an intelligent manner. The area covered by this annexation policy plan is an area primarily without urban development. There is no area containing urban development within ½ mile of the Town's boundary.

Thus, before any annexation petition is approved, the Town Council should consider the Town's ability to provide adequate municipal services to unincorporated areas that may become dependent on the Town and is in the interest of residents and property owners.

#### **EXTENSION OF MUNICIPAL SERVICES**

Extension and expansion of municipal services into the Town and neighboring areas covered by this annexation policy plan may be accomplished in several ways, including, without limitation, the following:

- 1. **Culinary Water:** The region is currently serviced by JSSD (Jordanelle Special Service District) for culinary water. All growth and expansion should be done in coordination with, and in cooperation with JSSD. As the Town grows and annexation petitions are approved, additional water resources/delivery may be obtained by:
  - 1.1 Extension of water-main lines through installation by developers. Some extensions of water-main lines may be eligible for reimbursement through impact fees. Any extension should be planned and coordinated with JSSD.
  - 1.2 In cooperation with JSSD, plan and construct new water storage facilities through a mix of developer funds, impact fees and Town funds. New storage facilities may be needed as development occurs in the areas covered by this annexation policy plan.
  - 1.3 Developers obtaining adequate water rights for their projects and then transferring those water rights to the Town for each new development (or JSSD as applicable).
  - 1.4 The Town may require that maintenance of culinary water supply lines remain with the developer or property owners' association.
- 2. **Sewer:** The region is currently serviced by JSSD (Jordanelle Special Service District) for sewer services. All growth and expansion should be done in coordination with, and in cooperation with JSSD. Each new development in the Town is required to connect to a sanitary sewer system. As the Town grows and annexation petitions are approved, the creation/expansion of a sewer system may be required. Probable service/expansion plans include:
  - 2.1 Developers, who will be responsible to coordinate with JSSD to extend the sewer lines and complete any necessary upgrades to provide sewer service to new developments. Some of the extensions and upgrades may be eligible for reimbursement through impact fees. (Because of topography, developers may be required to install lift stations to transport waste water to the treatment facility. The Town may require that ownership and maintenance of such lift stations remain with the developer or property owners' association.)

- 2.2 The Town may need to plan, and coordinate with JSSD to build additional capacity to serve areas that may be annexed.
- 2.3 The municipalities, which in the eastern part of Wasatch or Summit County may need to plan and coordinate with JSSD to construct a regional waste-water treatment facility. All new sewer facilities in the Town should work cooperatively with JSSD.
- 3. **Electricity:** The Town does not provide municipal electric service. As the Town grows and annexation petitions are approved, the expansion of the electric system within the Town will be the responsibility of the developers in cooperation with Rocky Mountain Power or successor electric delivery entities. The location and construction of all electric lines located above or below a public street; or within a public right-of-way must be approved by the Town.
- 4. **Public Safety:** The public safety services in all of Hideout including the area covered by this annexation policy plan are currently provided at the county level.
- 5. **Solid Waste Disposal:** As areas covered by this annexation policy plan are annexed by the Town, solid waste collection and disposal service will be provided in the same manner as is used in the remainder of the Town.
- 6. **Recreational Facilities:** Development results in an increased demand for recreational facilities. The Town Council has adopted an acceptable level of service in connection with imposition of recreation impact fees and may propose additional active recreation areas such as playing fields and parks and will improve existing facilities to provide service to the residents of areas annexed. The Town may also provide passive recreation facilities such as trails and nature parks. Developers may be given credit toward recreation impact fees for providing recreational facilities or the land for such facilities.
- 7. **Coordination with Other Entities:** As the boundaries of the Town of Hideout expand, other service providers will be affected. The Town will communicate and coordinate with the following entities, and others that may be affected, when appropriate:
  - 7.1 Wasatch County
  - 7.2 Wasatch School District
  - 7.3 Rocky Mountain Power
  - 7.4 Telecommunication Providers
    - 7.4.1 Utopia Fiber
    - 7.4.2 All West Communications
    - 7.4.3 Qwest Communications (Century Link)
  - 7.5 Dominion Energy
  - 7.6 Jordanelle Special Service District (JSSD)
  - 7.7 Wasatch County Fire District
  - 7.8 Wasatch County Sheriff's Office

- 7.9 Jordanelle State Park
- 7.10 Kamas
- 7.11 Park City
- 7.12 Summit County
- 7.13 Utah Department of Transportation (UDOT)

#### FINANCING OF SERVICES

Providing municipal services is expensive and is funded using many sources. Potential funding sources have been included in other parts of this annexation policy plan. In general, funding of extension and expansion of municipal services will include, without limitation, the following:

- 1. Installation of infrastructure by developers to serve new development projects.
- 2. Reimbursement for installation of some infrastructure from funds collected from impact fees.
- 3. Town sponsored improvement projects funded from Town general revenue.
- 4. Creation of special improvement districts.
- 5. Inter-jurisdictional projects in cooperation with state, county and other entities.

#### **TAX CONSIDERATIONS**

Property taxes in the Town are higher than those in the area covered by this annexation policy plan. Property taxes imposed for general county purposes are the same whether the property is within or without the boundaries of the Town. The area covered by this annexation policy plan is within County Service Areas. A comparison of the property tax rates in the year 2018 is shown in the following table:

	Unincorporated	Town of
	Wasatch Co. Area	Hideout
Wasatch County	.001445	.001445
Central Utah Water Conservancy	.000400	.000400
State Assess/Collection	.000121	.000121
Local Assess/Collection	.000210	.000210
County Bond	.000080	.000080
Multi County Assess/Collect	.000009	.000009
Basic ST School Levy	.001666	.001666
Wasatch School District	.004762	.004762
School District Bond	.001571	.001571
Charter School Levy	.000052	.000052
Library	.000174	.000174
Wasatch County Fire District	.000538	.000538

Health	.000101	.000101
Parks and Rec General	.000241	.000241
Town of Hideout		.000437
TOTAL	.011254	.011691

Source – Wasatch County Assessor's Office

As an example of Summit County unincorporated 2018 tax rates, the Richardson Flat area taxes are shown in the table below:

	Unincorporated
	Summit Co. Area
Summit County	0.000831
Snyderville Basin Water	0
Local Assess/Collection	0.000169
Basin Bond	0.000291
Multi County Assess/Collect	0.000009
Basic ST School Levy	0.001666
Park City School District	0.002664
Park City Charter School	0.000039
Park City Fire District	0.000726
Mosquito	0.000030
Basin Recreation	0.000621
Municipal (County Provided Municipal Services)	0.000622
TOTAL	0.007668

Source – Summit County Auditor's Office

While Hideout has one of the lowest property tax rates in Wasatch County, the property tax burden for existing residents will likely continue to increase as property taxes are used in part to fund Town services and the Town government.

#### COMMENTS FROM AFFECTED ENTITIES

Representatives of affected entities as defined by state law are invited to attend public review sessions of this annexation policy plan and provide comments. Their attendance and any comments they have provided are or will be recorded in the minutes of the Planning Commission and/or Town Council and have been considered by the Planning Commission and Town Council in connection with adopting this annexation policy plan.

The affected entities have been informed they have opportunity to provide additional information for consideration by the Planning Commission and Town Council. State law allows affected entities to submit written comments to the Town for a period of ten days after the Planning Commission public hearing. A statement addressing comments made by affected entities, and others, is attached hereto as **Appendix A**, and incorporated herein.

#### COMMENTS RECEIVED AT PUBLIC HEARINGS

Comments received by the Planning Commission have been recorded and filed with the minutes of any public hearing regarding the approval of this annexation policy plan and have been considered by the Planning Commission and Town Council in connection with adopting this annexation policy plan.

#### GAPS AND OVERLAPS WITH SURROUNDING MUNICIPALITIES

There may be gaps and overlaps between the areas covered by this annexation policy plan and similar policies adopted by neighboring municipalities. A review of other annexation policies indicates that no other municipality has an overlap with the Town of Hideout. State law does not require the gaps or overlaps in annexation policies of adjacent municipalities be eliminated.

## CURRENT POPULATIONS FOR THE TOWN OF HIDEOUT AND SURROUNDING COMMUNITIES

In adopting this annexation policy plan, the Planning Commission and Town Council considered the current populations of cities in the area. Populations are expected to grow in the future, albeit at a slower rate over the next five years.

### 2020 ESTIMATED POPULATION

Town of Hideout	1,253
Wasatch County	32,741
Summit County	45,491
Kamas	2,246
Park City	9,358
Heber City	15,387

2012 Baseline Projections – Utah Governor's Office of Management and Budget

#### FACILITIES NECESSARY TO PROVIDE MUNICIPAL SERVICES

The Planning Commission and Town Council are aware that additional facilities may be needed in order to provide municipal services to the areas covered by this annexation policy plan. The anticipated facilities have been included above under Extension of Municipal Services.

#### CONSIDERATION OF GENERAL PLAN

The Town Council finds that the information contained in this annexation policy plan is consistent with the goals and objectives of the other sections of the Town General Plan. This annexation policy plan promotes several of the goals of the entire General Plan.

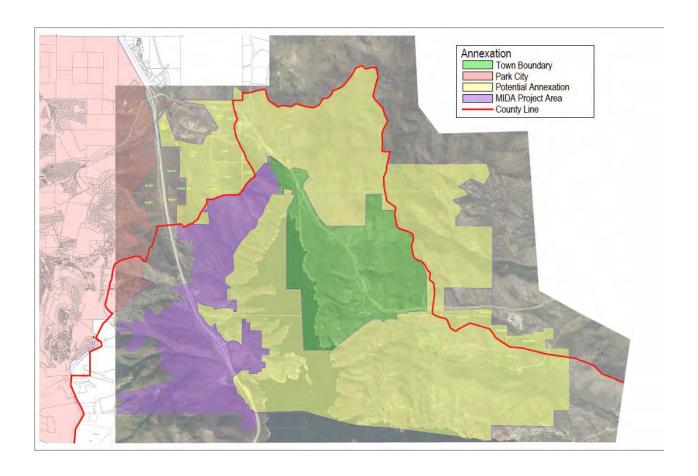
## INCLUSION OF AGRICULTURAL LANDS, FORESTS, RECREATION AREAS, AND WILDLIFE MANAGEMENT AREAS

The areas covered by this annexation policy plan are primarily intended for development. But where appropriate, the Town of Hideout is committed to preserving Open Space.

#### ANNEXATION POLICY MAP

The area covered by this annexation policy plan showing the proposed expansion area is shown on the map in Figure 9.1. This map is an illustration of the Town of Hideout's *potential* annexation boundary and is not intended to establish precise dimensions and/or surveyed boundaries.

FIGURE 9.1 – ANNEXATION MAP



### APPENDIX A - PUBLIC COMMENT

The town received formal comments from the following entities:

#### • Deer Vista, LLC

- Deer Vista expressed a desire to not be annexed into Hideout and requested to be removed from the Annexation Map.
- o Hideout acknowledges Deer Vista's desire to not be annexed, and as Hideout has no interest in annexing property where the affected property owner(s) are not willing participants; we respect Deer Vista's request. Hideout has no plans to initiate any annexation of Deer Vista without consent of the owner(s).
- O Deer Vista is already in Hideout's previous Annexation Declaration (from 2008). An Annexation Map should not create islands of parcels that are not included; therefore, respectfully, Hideout will keep Deer Vista in the map. If in the future, Deer Vista's circumstances and opinion alters, Hideout would welcome an annexation application from them.

#### • Summit County

- o Summit County objected to any property in Summit County being included in the Annexation Map. Among other things, Summit County emphasized the planning that Summit County has already engaged in regrading certain areas with the proposed annexation area. Summit County expressed concern that the Town's zoning ordinances may be inconsistent with Summit County's vision for some of the affected areas. Summit County also expressed concern that some areas within the proposed annexation area are contaminated lands and/or owned by Park City. Summit County also expressed a concern about the consequences of growth and development, including impacts on traffic on Highway 248.
- o Some of the parcels that are included are included at the request of property owners.
- However, in response to Summit County's request, Hideout has removed from the map some lands near Ouinn's Junction.
- o While recognizing that growth will impact traffic, Hideout is working with the Utah Department of Transportation (UDOT) on a corridor plan for Highway 248. The Town plans to continue to work with UDOT, Summit County, Wasatch County, and Park City regarding regional traffic plans.
- o The Town recognizes the importance of working with its neighbors regarding planning and zoning issues and if any properties within Summit County parcels are the subject of a future Annexation Action, Hideout looks forward to collaborating with Summit County to address compatible uses and region-wide zoning goals.
- o Hideout believes that increased dialogue with regional municipal governments, including Summit County, Wasatch County, and Park City will help to ensure quality future growth.

#### • Wasatch County

- Wasatch County objected to some of the stated goals of the Annexation Declaration. They also expressed concerns about the noticing effects to Wasatch County if these properties are included.
- o Hideout agrees with some of Wasatch County's comments regarding the goals of this annexation policy plan. Some of the goals are not specific to an annexation policy plan and have been removed in response to Wasatch County's comments.
- o Like Wasatch County, the Town supports of reasonable, logical and manageable growth. Hideout welcomes a better partnership with Wasatch County, and will seek to partner with Wasatch County to help foster such a partnership.

o Hideout believes that increased dialogue with regional municipal governments, including Summit County, Wasatch County, and Park City will help to ensure quality future growth.

#### JSSD

- o JSSD expressed concerns that Hideout may be seeking water and sewer options outside of JSSD. Further, there were concerns that JSSD would not be including in any planning for growth and capacity.
- Hideout acknowledges that JSSD is the water and sewer provider for the region, and Hideout has no intention to circumvent JSSD or provide services that are duplicative to those provided by JSSD.
- o Hideout has made significant changes to the annexation policy plan in response to JSSD's comments to reflect the Town's desire to continue working cooperatively and collaboratively with JSSD as the Town grows.
- o The Town expects that JSSD will be an important voice in any future annexation actions.

#### Park City

- o Park City expressed concerns about Hideout's the process (including notice to affected entities) which the Town employed in connection with this annexation plan. Park City also objected to Park City owned parcels being included in the annexation map. Park City also raised concerns about the joint planning between Park City and Summit County with respect to certain properties include in the annexation policy plan.
- o In response to Park City's objection, Hideout agreed to restart the statutory process for adopting this annexation policy plan to ensure that all affected entities had a chance to provide appropriate comment.
- o Hideout has invited all our regional partners to help establish a vehicle for better dialog and cooperation.
- o Hideout has removed all Park City owned parcels from the map and have removed the parcel where the Richardson Flats parking structure exists.
- o Hideout believes that increased dialogue with regional municipal governments, including Summit County, Wasatch County, and Park City will help to ensure quality future growth.

#### • Extell Mayflower Developer, LLC

- Extell objected to be included in the annexation map siting land-use and jurisdictional legalities.
- o Hideout concurs that the law gives MIDA pseudo municipality authority, and as such is immune to annexation by a neighboring municipality. Hideout has removed all MIDA property outside of Hideout's current town boundaries.

#### SkyRidge Development, LLC and Jordanelle Land Investors, LLC

- o Both entities objected to be included in the annexation map.
- Hideout understands the nature of the request and as both properties exist within the MIDA project area (a municipality by definition), Hideout has removed these properties from the map.

#### • Susan S. LeGlise, Ed.D – Private Resident of Deer Mountain

- o Dr. LeGlise expressed concerns about the value any annexation would bring to Deer Mountain and requested that Deer Mountain to be removed from the Annexation Map.
- o Deer Mountain is already in Hideout's previous Annexation Declaration (from 2008). An Annexation Map should not create islands of parcels that are not included; therefore, respectfully, Hideout will keep Deer Mountain in the map.